LOW WATER UPDATE

Inland Waterways Users Board Meeting #100 July 20, 2023

Patrick Chambers Chief, Operations & Regulatory Mississippi Valley Division

Ĩĸï

U.S. ARMY

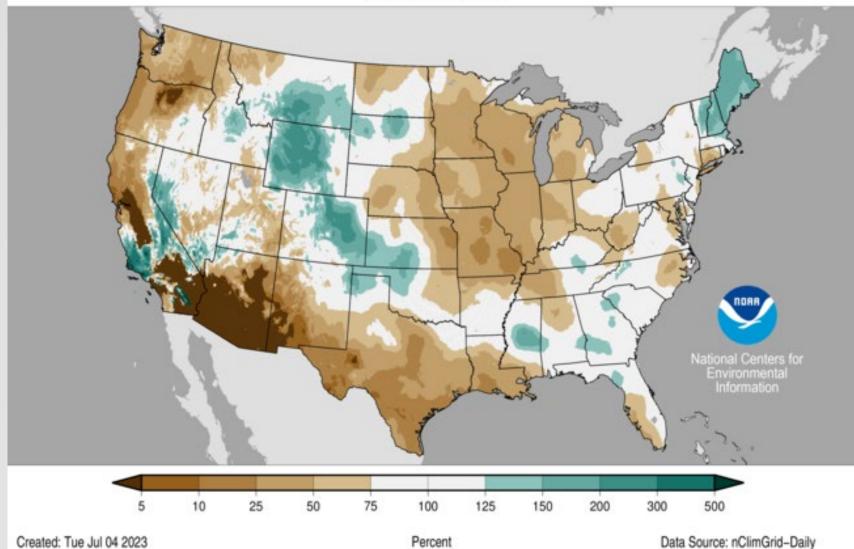


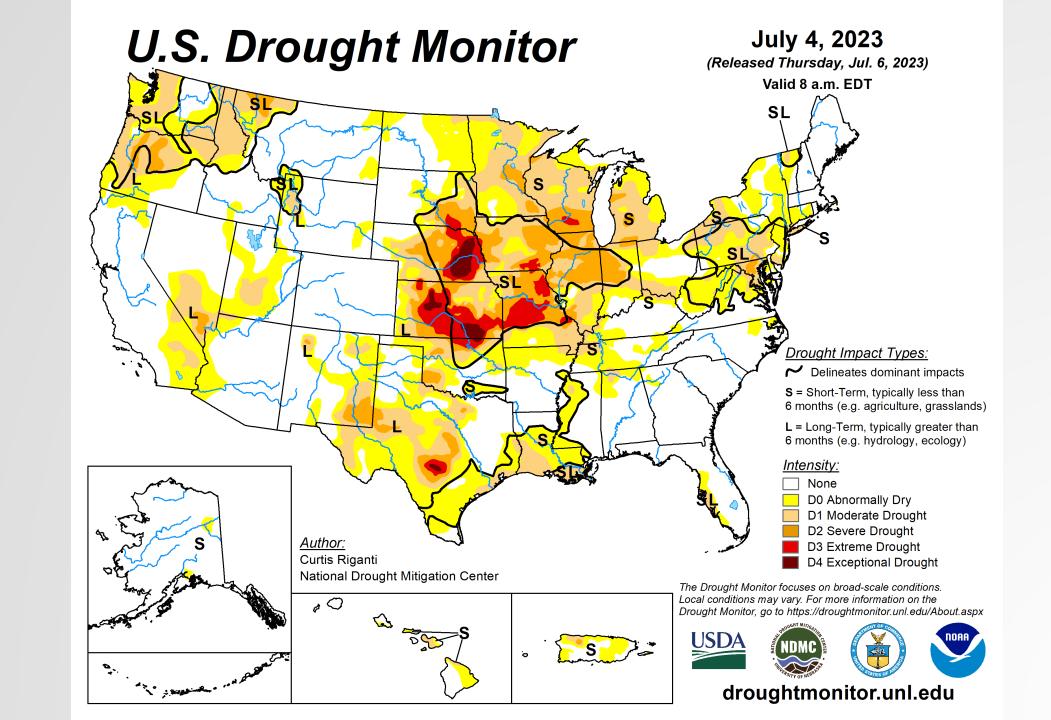
MAN MAN



Precipitation Percent of Average June 01–30, 2023

Base Period: 1991-2020

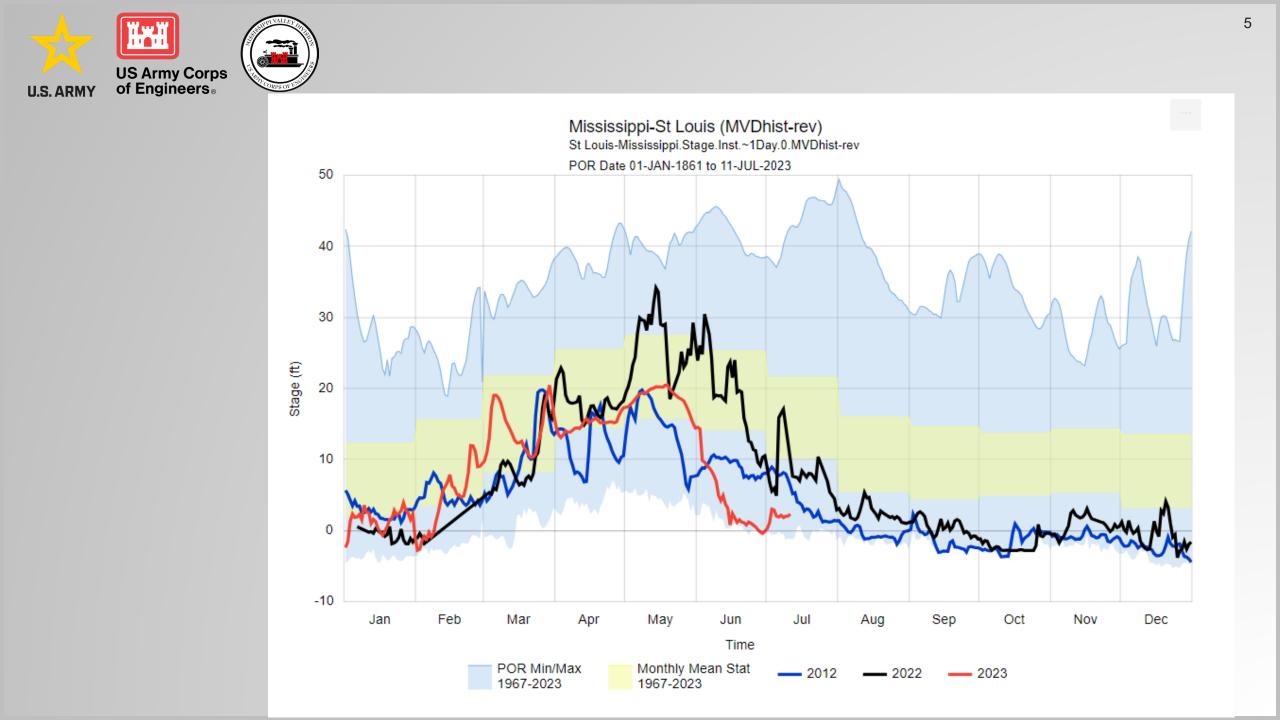


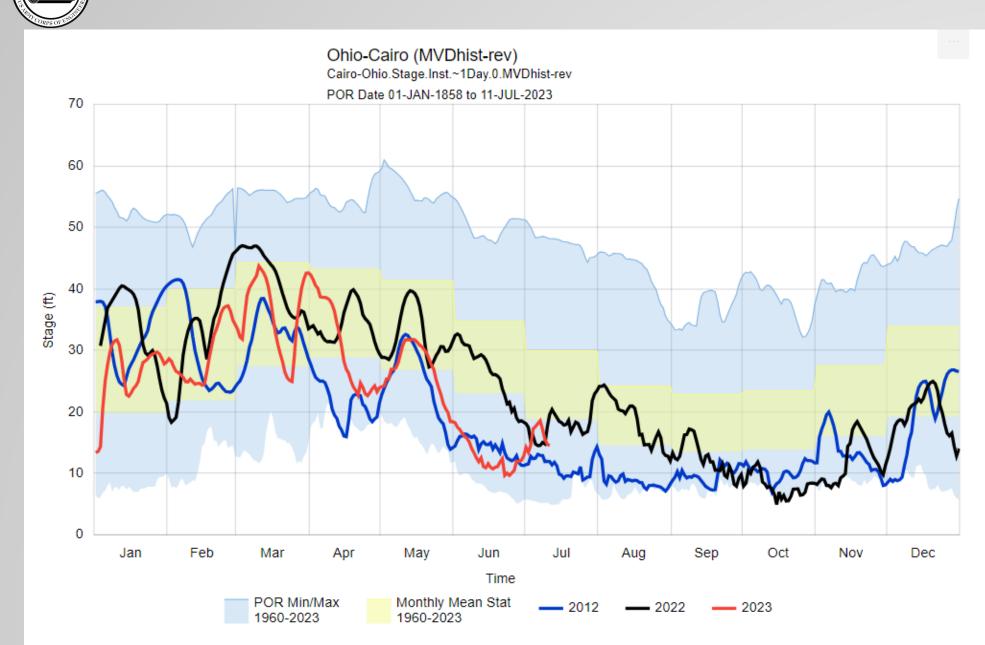




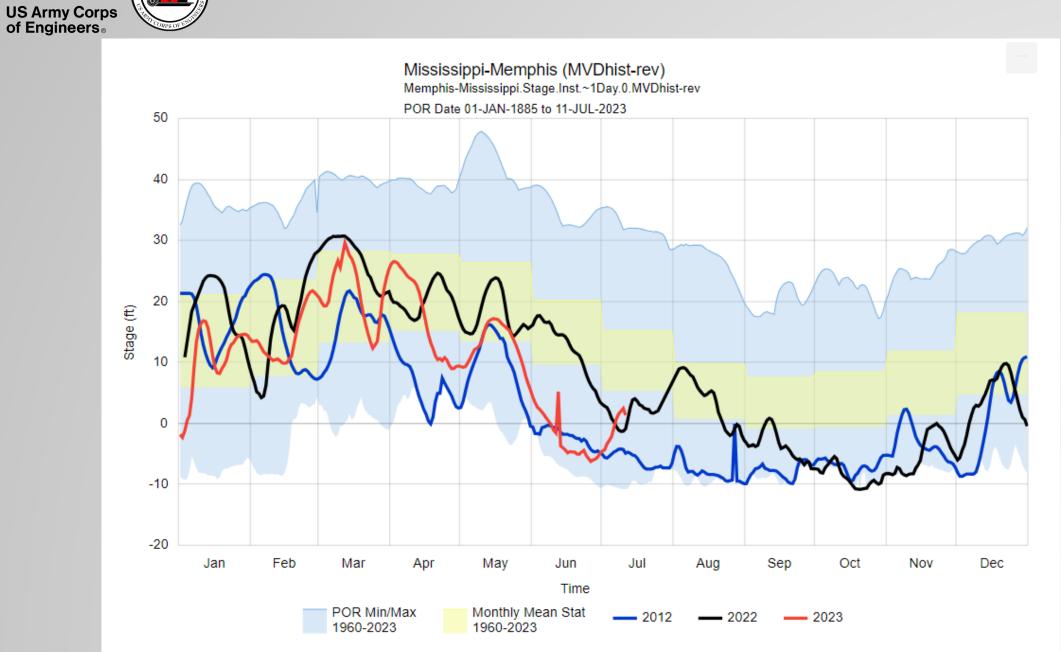
Current and Forecasted Stages								
Forecast Location	Current Stage	28 Day Forecasted Low Stage*	2022 Low Stage	2012 Low Stage	1988 Low Stage	Post 1965 Record Low		
St. Louis, MO	1.9'	-2.0'	-3.7 (25-Dec)	-4.4	-3.2	-5.2 (1989)		
Cairo, IL	14.6'	7.0'	5.0 (15-Oct)	7.2	4.9	4.9 (1988)		
Memphis, TN	1.4'	-8.5'	-10.8 (21-Oct)	-9.8	-10.7	-10.8 (2022)		
Vicksburg, MS	12.0'	6.5'	-0.4 (25-Oct)	-1.1	-1.6	-1.6 (1988)		
Baton Rouge, LA	8.1'	5.7'	4.2 (21-Oct)	3.4	1.8	1.8 (1988)		

*28 Day Forecasted Stages are estimates based on long range precipitation forecasts in addition to various other factors. Therefore, forecasted stages are subject to inherent inaccuracies.





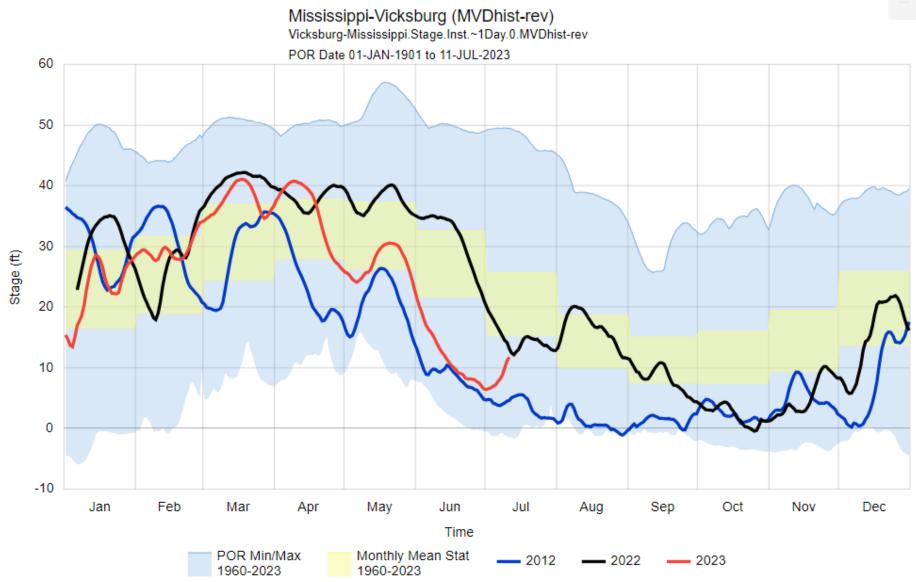
US Army Corps of Engineers®



U.S. ARMY









MS VALLEY LOW FLOW STATUS

11 JULY 2023

· Graphic below describes flows on each of these systems that are supplying flow to the mainstem Mississippi River

U.S. ARMY

9

Current

47,000

29,000

18,000

Arkansas/White Rivers % of

Vburg

Flow

7%

Flow

Stage

Current

25,000

Total

Flow

% of

Vburg

Flow

10%

28 Day

Forecast

249,000 3.9

> New Orleans (RM 102.8)

MS River @ Vicksburg

Current

363,000

11.9

28 Day

Forecast

25,000

Total

Flow Gavin's Pt

Release

Main Stem

Flows

 Also included are current active dredge locations Upper Mississippi River MS River @ St. Louis % of % of 28 Day Cairo Cairo 28 Day Current Forecast **Missouri River** Flow Flow Current Forecas % of Cairo % of Cairo Total Flow 70,500 27% 46,000 24% Forecast Flow Flow Flow 117,500 18% 40,000 21% Stage 2.3 St. Louis **Ohio River** 11% 16% 31,000 (RM 179.6) % of Cairo 28 Day Current 7% 9,000 5% Flow Forecast Total 140,000 54% 105,000 Ohio River @ Cairo Flow 28 Day Main Cairo Current Forecast (RM 953.0) Stem 90,000 35% 75,000 Flow Flow 257,000 191,000 Kentucky Stage 14.8 6.5 /Barkley 50,000 19% 30,000

E1 - - - -

*Ohio River forecasts do not account for fluctuations resulting from TVA peaking operations.

	F	low						
	Dredge Status UMR=Upper MS River LMR=Lower MS River							
	OWN-Opper wis river Livin-Lower wis river							
Memphis (RM 735.9)	No.	Dredge	Location	Notes				
	1	Hurley	UMR 16 Scudder	Began dredging 12 Jul				
	2	lowa	Memphis Harbor	Normal O&M work				
Vicksburg (RM 435.7)	3	Jadwin	LMR 487 Stack Island	MVD is currently reviewing conditions and surveys for next location.				
	4	Enterprise	LMR 483 Lake Providence	Normal O&M work				
	5	Wallace McGeorge	LMR 219 Sardine Point Crossing	Normal O&M work				
	6	Glenn Edwards	LMR 175 Smoke Bend Crossing	Normal O&M work				
	7	Wheeler	New Orleans District	Dockside				
	8	Dodge Island	Southwest Pass	Normal O&M work				
	9	Padre Island	Southwest Pass	Normal O&M work				

t

86,000

-1.0

% of Cairo

Flow

55%

39%

16%



.

KEY POINTS

- 17 Dredges Operating throughout the system:
 - 7 Mechanical on Upper Miss (4 contract, 3 government)
 - 1 Government Cutterhead on Upper Miss (GOETZ)
 - 2 Government Dustpans on Upper Miss (HURLEY, POTTER 16 JUL)
 - 1 Government Dustpan on Lower Miss (JADWIN)
 - 2 Contract Cutters (Harbors-Memphis, Vicksburg)
 - 1 Contract Dustpan on Lower Miss (WALLACE McGEORGE Deep Draft)
 - 3 Contract Hopper on Lower Miss (1-Deep Draft crossings and 2-SWP)
- USACE and TVA continue to have constant communications to try to mitigate oscillations in stage and flow below Olmsted. TVA has agreed to optimize operations as conditions allow. Drawdowns to winter pool of both Barkley and Kentucky reservoirs began the week of 6 JUL and should provide some additional flow to the Lower Ohio and Lower MS Rivers. These drawdown operations will last until early October pending rainfall.
- Beginning the end of June, flow conditions in the MS River at New Orleans became low enough that New Orleans District Engineering Division
 recommended construction of the saltwater barrier sill. MVN secured a dredge contract to construct the sill and work began sill construction on 11 July,
 with estimated completion NLT 04 Aug 2023.
- Vicksburg and Memphis Districts are each acquiring 1 additional contract cutterhead dredge for harbor dredging efforts. These additional dredges should be under contract within the next 30 days.
- As of 11 July 2023, the Jadwin has worked for 5 days in MVM and 24 days in MVK. MVP has worked more than expected by dredging 24 hours/day rather than 12hours/day.
- Communication on low water conditions are through bi-weekly meetings with the Lower Mississippi River Committee (LOMRC), as needed meetings with the River Industry Action Committee (RIAC) and River Industry Executive Task Force (RIETF), and weekly meetings between the MVD Districts to prioritize dredging projects.

*Low Water Reference Plane - The Low Water Reference Plane (LWRP) on the Mississippi River is used to establish the crown elevation for dikes, revetments, dredge cuts, and other engineering works. It is also used by navigation interests to obtain a general understanding of the depth of water available at critical locations in the river.



ADDITIONAL HIGHLIGHTS

11 JULY 2023

- Work to minimize stage fluctuations at Cairo
 - Daily coordination calls with LRD and TVA when Cairo is @ 14 ft and falling
- Tracking funds
 - Working daily burn rates vs 'on-hand' funding to inform HQ of any additional needs
- Currently working "Low Water Action Plan" in coordination with industry
 - For review with Industry Partners, USCG, other agencies as appropriate by September 2023
- Weekly coordination calls with RSDDT to prioritize dredge work
- Consistent communication with industry partners LOMRC, RIAC, and RIETF to discuss river conditions and dredging operations
- Ensuring Harbors are dredged before harvest season
 - MVM has RFP due 13 Jul for an extra cutterhead dredge
 - MVK awarded a task order (Crosby) for an additional cutterhead dredge to work the Mississippi River Harbors
- Hopper dredge GLENN EDWARDS working in deep draft crossings
- Dustpan age and repair needs





District Commanders



ST. LOUIS COL Andy Pannier



VICKSBURG COL Christopher Klein



ROCK ISLAND

COL Jesse

Curry

MEMPHIS COL Brian Sawser

NEW ORLEANS COL Cullen Jones

Mr. Jim Bodron Director of Programs



BG Kimberly Peeples

Commanding General, MVD



LTC (P) Jeremiah Gipson Deputy Commander, MVD Secretary, MRC

aretary, mino



Reeder Civilian 2018

Hon. James

Hon. Robert Miller, Ph.D. Civilian 2022 The Mississippi River Commission



Hon. Riley James Civilian 2020







Brig Gen. Geoff Van Epps Northwestern Division

BG Mark Quander Lakes and River Division

Dr. Beth Fleming Director, Regional Business